

NO PHYSICAL BOUNDS UTILITY POLE STEEL PW SET

- 1. FINISHED GRADE FOR ALL PARTS OF THE DRIVEWAY SHALL NOT EXCEED 12 PERCENT.
- 2. THE CLEARED AND GRADED WIDTH OF THE DRIVEWAY SHALL NOT BE LESS THAN 20 FEET. THE MINIMUM DRIVEWAY WIDTH SHALL NOT BE LESS THAN 16 FEET WITH A TRAVEL WAY WIDTH OF NOT LESS THAN 12 FEET AND 4 FOOT SHOULDERS TO EACH SIDE.
- 3. SHOULDERS SHALL BE TOP SOLED, SEEDED WITH AN APPROPRIATE GRASS OR GRASS BLEND, AND MULCHED.
- 4. PASSING TURNOUTS SHALL BE PLACED AT NO MORE THAN FIVE HUNDRED FOOT INTERVALS ALONG THE LENGTH OF THE DRIVEWAY. THE PASSING TURNOUTS SHALL HAVE AN ADDITIONAL 4 FEET OF THE SHOULDER WIDTH. 5. ALL ROOTS AND STUMPS SHALL BE GRUBBED, EXCAVATED AND REMOVED
- FROM THE TRAVEL WAY AND SHOULDERS. 6. ALL UNSUITABLE AND UNSTABLE MATERIALS SHALL BE COMPLETELY EXCAVATED AND REMOVED AND ALL ROCKS OR BOULDERS LARGER THAN 6 INCHES ACROSS SHALL BE EXCAVATED TO AT LEAST 8 INCHES BELOW FINISHED GRADE.
- 7. THE FOUNDATION COURSE OF THE DRIVEWAY SHALL BE A MINIMUM OF 6 INCHES OF CLEAN, RUN OF BANK GRAVEL
- 8. FINAL COURSE OF THE DRIVEWAY SHALL BE A MINIMUM OF 4 INCHES OF ITEM 4 OR PROCESSED GRAVEL.

FOR DRIVEWAYS UP TO 500' IN LENGTH: GRADE FOR ALL PARTS OF THE DRIVEWAY SHALL NOT EXCEED 12 PERCENT.

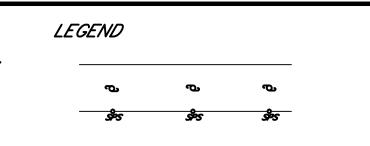
- 2. THE MINIMUM DRIVEWAY WIDTH SHALL NOT NOT BE LESS THAN 16 FEET WITH A TRAVEL WAY WIDTH OF NOT LESS THAN 12 FEET. 3. A DEVELOPMENT PLAN FOR THE DRIVEWAY TOGETHER WITH ROAD PROFILES AND OTHER INFORMATION AS MAY BE REQUIRED BY THE TOWN BUILDING INSPECTOR, SHALL ACCOMPANY PLANS FOR CONSTRUCTION ON THE PROPERTY AT THE TIME AN APPLICATION FOR A BUILDING PERMIT IS MADE. THE DEVELOPMENT PLAN AND PROFILES SHALL SHOW CONFORMITY OF THE PROPOSED DRIVEWAY CONSTRUCTION WITH THESE STANDARDS. THESE PLANS SHALL BE PREPARED BY A UNENDED PROFESSIONAL ENVIREMENT SHALL BE PREPARED BY A
- ONAL ENGINEER AND SHALL BEAR THE SEAL AND SIGNATURE OF SUCH ENGINEER.
- 4. UPON COMPLETION, THE APPLICANT'S ENGINEER SHALL CERTIFY TO THE TOWN THAT THE DRIVEWAY HAS BEEN CONSTRUCTED IN ACCORDANCE WITH THE APPROVED PLANS AND WITH THESE SPECIFICATIONS. SUCH CERTIFICATE OF OCCUPANCY THE APPLICATION FOR ISSUANCE OF A CERTIFICATE OF OCCUPANCY FOR THE IMPROVEMENTS. SUCH CERTIFICATION SHALL BE IN THE FORM OF AN AS-BUILT SURVEY OF THE DUREWAY AND OTHER IMPROVEMENTS TO THE PROPERTY THE DRIVEWAY AND OTHER IMPROVEMENTS TO THE PROPERTY. 5. THE DRIVEWAY CONSTRUCTION REQUIREMENTS AS SHOWN ON THE FINAL
- DEVELOPMENT PLAN OR PLAT APPROVED BY THE PLANNING BOARD SHALL BE REFERENCED IN THE DEED FOR THE PROPERTY UPON TRANSFER.

SEASONAL DRAINAGE SWALE NOTE:

THE OWNERS OF PARCEL A–1 SHALL HAVE THE RIGHT TO CONTINUE TO DRAIN SEASONAL RUNOFF THROUGH THE EXISTING GRASS DRAINAGE SWALES, SHOWN HEREON, LOCATED ON PARCEL A–2 UNTIL AN ALTERNATE ARRANGEMENT CAN BE MADE BETWEEN THE OWNERS OF PARCEL A-1 AND PARCEL A-2.

	OF WASHIN VER / APF			
UNDERSIGN CERTIFY TI	RSIGNED APPLIC NED OWNER OF HAT THEY ARE D ITS CONTENTS	THE PROPER	TY SHOWN H TH THIS MAP	EREIN AND
ALL COND UNDERSTA ALL COND	ITIONS OF APPR ND THER OBLIG ITIONS OF SUBD THIS MAP IN O	OVAL. THE A SATION TO THE VIASION APPR	VPPLICANT AN E TOWN TO ROVAL AND C	ND TH COMP CONSE
OWNER				
DATE				
APPLICANT	-			
DATE				
TOWN O	F WASHING PLAN	GTON PL. APPROV.		BOA.
			FRTY AS DE	
REON WAS A	EVELOPMENT FR PPROVED BY A	MAJORITY O	F THE MEMOR	TRS C
REON WAS A	PPROVED BY A WASHINGTON PL	MAJORITY O	F THE MEMOR	TING

DATE



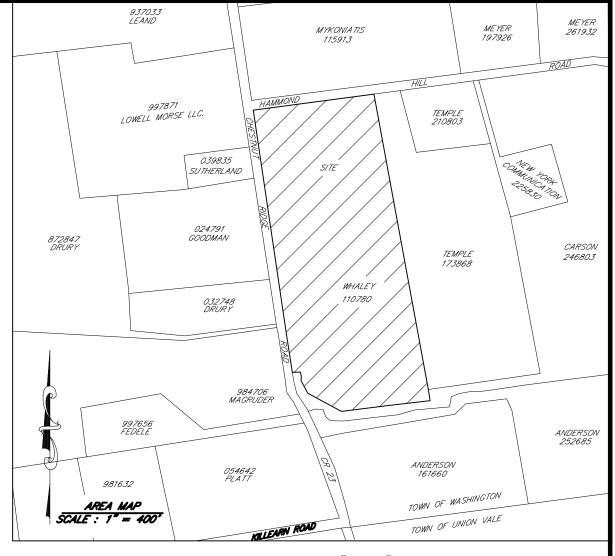
FOR DRIVEWAYS IN EXCESS OF 500 LINEAR FEET:

- 9. THE TRAVEL WAY, PASSING TURNOUTS, SHOULDERS AND FLOW LINE OF OF DRAINAGE DITCHES AND SWALES SHALL BE MAINTAINED IN SATISFACTORY CONDITION TO ASSURE SAFE AND CONTINUOUS, YEAR ROUND ACCESS FOR ALL VEHICLES.
- 10. TREES AND SHRUBS SHALL BE TRIMMED AND MAINTAINED SO AS NOT TO HANG INTO OR OBSTRUCT THE TRAVEL WAY, PASSING TURNOUTS AND SHOULDERS, OVERHEAD BRANCHES SHALL BE TRIMMED TO A HEIGHT OF NOT LESS THAN 13 FEET.
- 11. A DEVELOPMENT PLAN FOR THE DRIVEWAY, TOGETHER WITH ROAD PROFILES T. A DEVELOPMENT FLAN FOR THE DRIVEWAY, TOGETHER WITH FOAD PROFILES AND OTHER INFORMATION AS MAY BE REQUIRED BY THE TOWN BUILDING INSPECTOR, SHALL ACCOMPANY PLANS FOR CONSTRUCTION ON THE PROPERTY AT THE TIME AN APPLICATION FOR A BUILDING PERMIT IS MADE. THE DEVELOPMENT PLAN AND PROFILES SHALL SHOW CONFORMITY OF THE PROPOSED DRIVEWAY CONSTRUCTION WITH THESE STANDARDS. THESE PLANS SHALL BE PREPARED BY A LICENSED PROFESSIONAL ENGINEER AND SHALL BEAR THE SEAL AND SIGNATURE OF SUCH ENGINEER.
- 12. UPON COMPLETION, THE APPLICANT'S ENGINEER SHALL CERTIFY TO THE TOWN THAT THE DRIVEWAY HAS BEEN CONSTRUCTED IN ACCORDANCE WITH THE APPROVED PLANS AND WITH THESE SPECIFICATIONS. SUCH CERTIFICATION SHALL ACCOMPANY THE APPLICATION FOR ISSUANCE OF A CERTIFICATE OF OCCUPANCY FOR THE IMPROVEMENTS. SUCH CERTIFICATION SHALL BE IN THE FORM OF AN AS-BUILT SURVEY OF THE DRIVEWAY AND OTHER IMPROVEMENTS.
- 13. THE DRIVEWAY CONSTRUCTION REQUIREMENTS AS SHOWN ON THE FINAL DEVELOPMENT PLAN OR PLAT APPROVED BY THE PLANNING BOARD SHALL BE REFERENCED IN THE DEED FOR THE PROPERTY UPON TRANSFER.

EROSION CONTROL NOTES

AT THE TIME OF APPLICATION FOR A BUILDING PERMIT. AND PRIOR TO ANY LAND CLEARING OR SITE PREPARATION WORK FOR CONSTRUCTION OF IMPROVEMENTS ON ANY OF THE LOTS AS APPROVED HEREIN, AN EROSION AND SEDIMENT CONTROL PLAN SHALL BE PREPARED IN ACCORDANCE WITH SECTION 335 OF THE TOWN ZOWING LAW SHALL BE SUBMITTED TO THE PLANNING BOARD FOR REVIEW AND APPROVAL. NO BUILDING PERMIT SHALL BE ISSUED FOR ANY IMPROVEMENT UNTIL THE EROSION AND SEDIMENT CONTROL PLAN HAS BEEN APPROVED.

THE DISCHARGER, OWNER OR OPERATOR SHALL AT ALL TIMES COMPLY WITH THE NEW YORK STATE SPDES GENERAL PERMIT (GP-02-01) REQUIREMENTS. A COPY OF ANY COMPLETED NOTICE OF INTENT SUBMITTED TO THE NEW YORK STATE DEPARTMENT OF ENVIRONMENTAL CONSERVATION PURSUANT TO GP-02-01 SHALL BE SUBMITTED TO THE PLANNING BOARD.



"NOTES"

REFERENCE IS HEREBY MADE TO THE FOLLOWING MAPS:

- 1. MAP ENTITLED "MAP OF TILDSLEY SUBDIVISION SECTION II" FILED MAP NO. 9996A RECORDED AT THE DUTCHESS COUNTY CLERKS OFFICE ON JUNE 2, 2004 2. MAP ENTITLED "LOT LINE CHANGE BETWEEN TYLDSLEY AND TULLER/TEMPLE" FILED MAP NO. 9996B RECORDED AT THE DUTCHESS COUNTY CLERKS OFFICE ON MARCH 21, 2005
- "UNAUTHORIZED ALTERATION OR ADDITION TO A SURVEY MAP BEARING A LICENSED LAND SURVEYORS SEAL IS A VIOLATION OF SECTION 7209, SUB-DIVISION 2, OF THE NEW YORK STATE EDUCATION LAW."

SURVEYED FROM RECORD DESCRIPTION AND AS IN POSSESSION.

SURVEY SUBJECT TO ANY RIGHT, TITLE OR INTEREST THE PUBLIC MAY HAVE FOR HIGHWAY USE.

SUB-SURFACE STRUCTURES NOT VISIBLE OR READILY APPARENT ARE NOT SHOWN AND THEIR LOCATION AND EXTENT ARE NOT CERTIFIED. ASSUMED ROAD LINE SHOWN HEREON BASED ON A 3 ROD ROAD.

SUBJECT TO COVENANTS, EASEMENTS, RESTRICTIONS, CONDITIONS AND AGREEMENTS OF RECORD.

DWELLING SHOWN HEREON SERVED BY UNDERGROUND UTILITIES.

ZONING DESIGNATION : RR – 10

ZONING DISTRICT INFORMATION : POTENTIAL AQUIFER SOILS : NO

CERTIFIED AGRICULTURAL DISTRICT : NO PRIME AGRICULTURAL SOILS : NO AGRICULTURAL SOILS OF STATEWIDE IMPORTANCE : YES

OWNER OF RECORD:

ROBERT B. WHALEY MELANIE S. WHALEY PO BOX 592 MILLBROOK, NEW YORK 12545

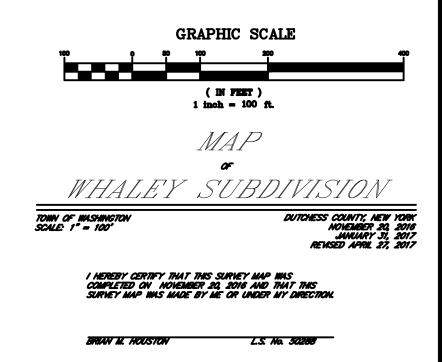
REFERENCE DEED: DOCUMENT No. 02-2004-9196

TAX ID No.: 135889–6963–00–110780–00

TOTAL ACREAGE BEFORE SUBDIVISION: 31.20 ACRES

TOPOGRAPHY SHOWN HEREON TAKEN FROM THE DUTCHESS COUNTY GEOACCESS VER SITE 5' CONTOUR INTERVA

THE PROPOSED PARCEL A-2 SHOWN HEREON TO BE DEED RESTRICTED TO BUILD INSIDE OF THE BUILDING ENVELOPE SHOWN HEREON.



POOL & DRIVEWAY BY CRISP ARCHITECTS LAND SURVEYORS



INING BOARD

PTY AS DEPICTED THE MEMBERS OF AT A MEETING HELD ON T'S STE PLAN APPRVAL NE BEEN MADE TO ENSURE COMPLETE CONDITIONS

TO ORIGINAL SURVEY BY BLY & HOUSTON LLP,